

Transformative climate services for decision-makers based on observational data

Wednesday 6 Dec. 2023, 16:45—18:15 UTC+4 SE Room 6 & online

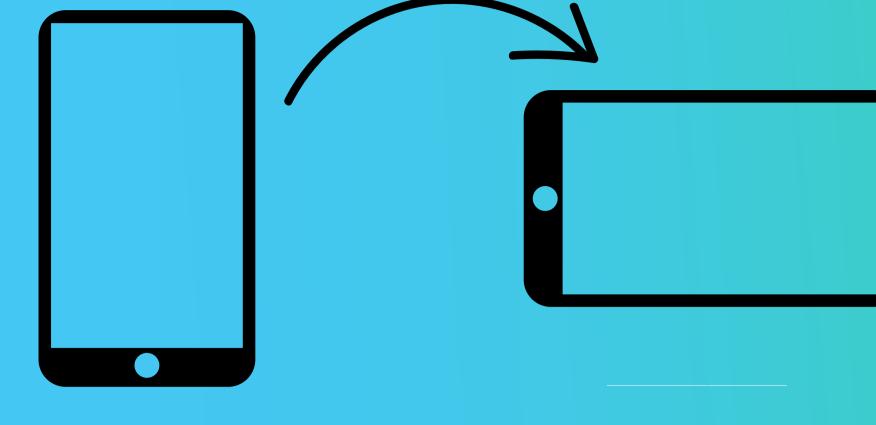
icos-ri.eu












Are you reading this document on a smartphone? Change to landscape for a better accessibility!

Transformative climate services are crucial to leverage efficient climate mitigation actions. By mobilising available knowledge, resources and skills, accounting for local realities and using actual data from observations, these services provide decision-makers with tools to tackle their climate-related issues. Drawing, amongst others, on their experience in the KADI project (kadi-project.eu), our speakers will share their insights and experiences on co-designing and implementing climate services, showcasing African and European success stories as transferrable references.



Direct access to the live stream

Speakers



To meet UNFCCC's observational needs, the European Space Agency (ESA) initiated the Climate Change Initiative (CCI), a R&D effort by ESA's member states to produce long-term, global scale, satellite datasets for key components of the climate system, the Essential Climate Variables as defined by the Global Observing System (GCOS). CCI leverages ESA's 40-year global EO archives to contribute significantly to UNFCCC-required ECV databases. ESA CCI program most mature ECVs are now backed by operational climate services like Copernicus (C3S).

surface activities. The division oversees implementing ESA's climate program, the Climate Change Initiative (CCI). The climate-quality datasets produced by CCI are a major contribution to the evidence base used to understand climate change, which drives international action. Prior to ESA he has held position in the research departments of the European Centre for Medium Range Weather Forecast (ECMWF) as well as of the French Meteorological service (Meteo-France) working on land surface analysis. His activities at ESA are mainly shared between ESA Climate program (ESA Climate Change Initiative), program in support of international development (GLOBAL DEVELOPMENT ASSISTANCE (esa.int) and EOAFRICA (EO AFRICA – Research and Development Facility (eoafrica-rd.org), all implemented under the Directorate of Earth Observation Programmes. **Connect with Clement Albergel on LinkedIn**

Clement Albergel is a scientist working at the European Space Agency (ESA) Climate and Long-term Action division in the UK, focusing on land



Professor at the Department of Geography and Geology University of Turku

Climate services in Africa need to be more demand-driven, localized, community-engaging and accessible for learning and for public decision- making. How can we practice open science of the 21st

century so that opportunities around the revolution of open data and digital technologies, community engagement and youths skills-building can be turned into contextually smart, actionable and impactful climate service solutions? Niina Käyhkö is a Professor at the Department of Geography and Geology, University of Turku, Finland. She has 20 years of experience working on innovative digital geospatial data solutions in rapidly developing countries and she is one of the leaders of the Resilience Academy.

Connect with Niina Käyhkö on LinkedIn



Climate scientist Kenya Meteorological Services Nairobi, Kenya's capital with a population of about 5 million people, is characterised by a diverse range of microclimates and different surface characteristics. Paved roads and high-rise buildings interspersed

Joyce Kimutai

informal settlements show dense tin housing, little vegetation, and limited access to public utilities and services. Nearly half the population lives in informal settlements on about 1% of the land. This leads to literally hotspots for heat stress during the 4 to 5 hotter months of the year. The pilot will scope climate service needs related to extreme heat with a key component exploring the efficacy of co-production and provision of temperature forecasts. Joyce is a climate scientist with Kenya Meteorological Services. Her research has increasingly focused on analysing climate extremes and coproduction of climate services with different stakeholders in Kenya. She is the alternate IPCC Focal point for Kenya and negotiates for Kenya on agenda items under Science, Review and Systematic observations, and loss & damage at UNFCCC COP sessions. She participated as one of the Lead authors for the IPCC Special Report on Climate Change and Land in the Sixth Assessment Cycle (AR6).

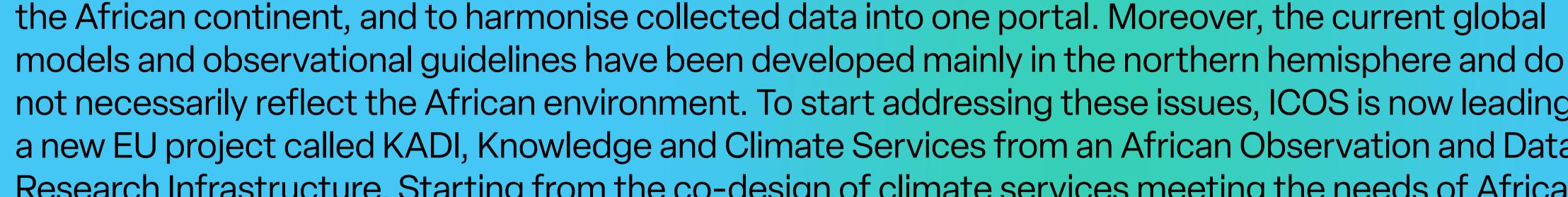
with low vegetation typify the central business district and the suburbs, while large neighborhoods of

There is currently no long-term infrastructure to standardise the operation of the existing stations on

Director General Integrated Carbon Observation System

Joanna Masic

Connect with Joyce Kimutai on LinkedIn



not necessarily reflect the African environment. To start addressing these issues, ICOS is now leading a new EU project called KADI, Knowledge and Climate Services from an African Observation and Data Research Infrastructure. Starting from the co-design of climate services meeting the needs of African

stakeholders, KADI aims at improving the knowledge about climate change in Africa and at developing tools to combat its impacts. The ultimate aim is to design a pan-African climate observation research infrastructure. Dr. Werner Kutsch is the Director General of the Integrated Carbon Observation System (ICOS) since March 2014. He is a biologist, plant ecologist and ecosystem scientist by education and has worked on ecosystem carbon cycling and carbon-climate feedbacks for 25 years in Europe and Africa. Dr Kutsch is now leading the further development ICOS which includes services based on ICOS data for scientists and for societies. **Connect with Werner Kutsch on LinkedIn**

Global Lead for Sustainable City Infrastructure and Services **Lead Urban Specialist** World Bank The Resilience Academy presents a model for localizing digital skills and harnessing low-cost local

for generating digital services and AI models used in climate exposure, hazard, vulnerability and risk

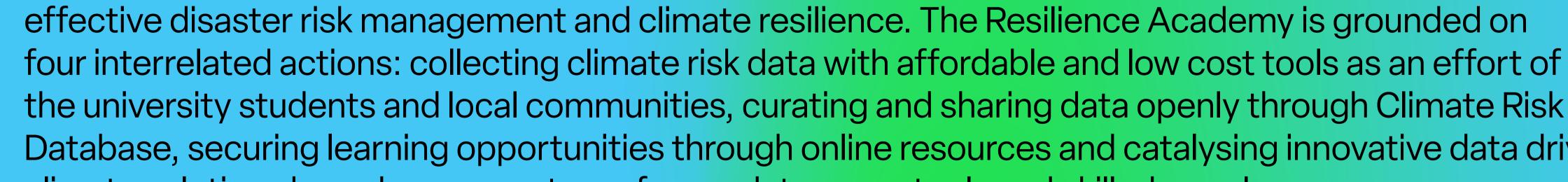
Joanna Masic is the Global Lead for Sustainable City Infrastructure and Services and Lead Urban Specialist (Cities and Climate Change)

technologies for climate risk management. This talk will showcase affordable and sustained approaches

Lecturer at the Dept. of Geospatial Sciences and Technology Ardhi University

Connect with Joanna Masic on LinkedIn

Zakaria Ngereja



assessment.

at the World Bank.

the university students and local communities, curating and sharing data openly through Climate Risk Database, securing learning opportunities through online resources and catalysing innovative data driven

climate solutions based on ecosystem of open data, open tools and skilled people. Zakaria Ngereja is a Lecturer at the Dept. of Geospatial Sciences and Technology, Ardhi University, He has 17 years of experience working on higher education in geospatial science in Tanzania. He is an advocate of open digital geospatial data for climate resiliency and spatial data infrastructure. Driven by a dedicated passion, he strives to advance the application of geospatial technology and solutions across diverse domains in Tanzania. He is one of the leaders of the Resilience Academy.

Tanzania Resilience Academy is a university partnership and service delivery program aiming to

improve digital skills, competences and employment of the university students and graduates for more



Vice-Director Institute for Atmospheric and Earth System Research

Tuukka Petäjä

Connect with Zakaria Ngereja on LinkedIn

Tukka Petäjä will address the opportunities of comprehensive atmospheric observations with a particular focus on combining data from co-located european research infrastructures. This allows a thorough analysis of climate change, air quality and ecosystem processes in the changing environmental conditions. Particularly, Tukka will connect air quality in the cities and recent work done in Africa.

Prof. Tuukka Petäjä has over 20 years of research experience related to experimental atmospheric sciences. He is the Vice-Director of Institute for Atmospheric and Earth System Research responsible for research in the aerosol domain, research infrastructures and long-term observations and a highly cited scientist.









